






LEGEND

-  Municipal Boundary
-  Traffic Network
-  50:1 Runway Protection Zone
-  7:1 Transition Zone
-  Approximate Airport Impact Area

NORTH ↑

0 1600 3200 Feet

AVIGATION ANALYSIS